

145° 39' 30"

NOTES TO USERS

FENIA

⁵74^{000m}E

For information and questions about this map, available products associated with this FIRM including historic versions of this FIRM, how to order products or the National Flood Insurance Program in general,

please call the FEMA Map Information eXchange at 1-877-FEMA-MAP (1-877-336-2627) or visit the FEMA Map

Service Center website at http://msc.fema.gov. Available products may include previously issued Letters

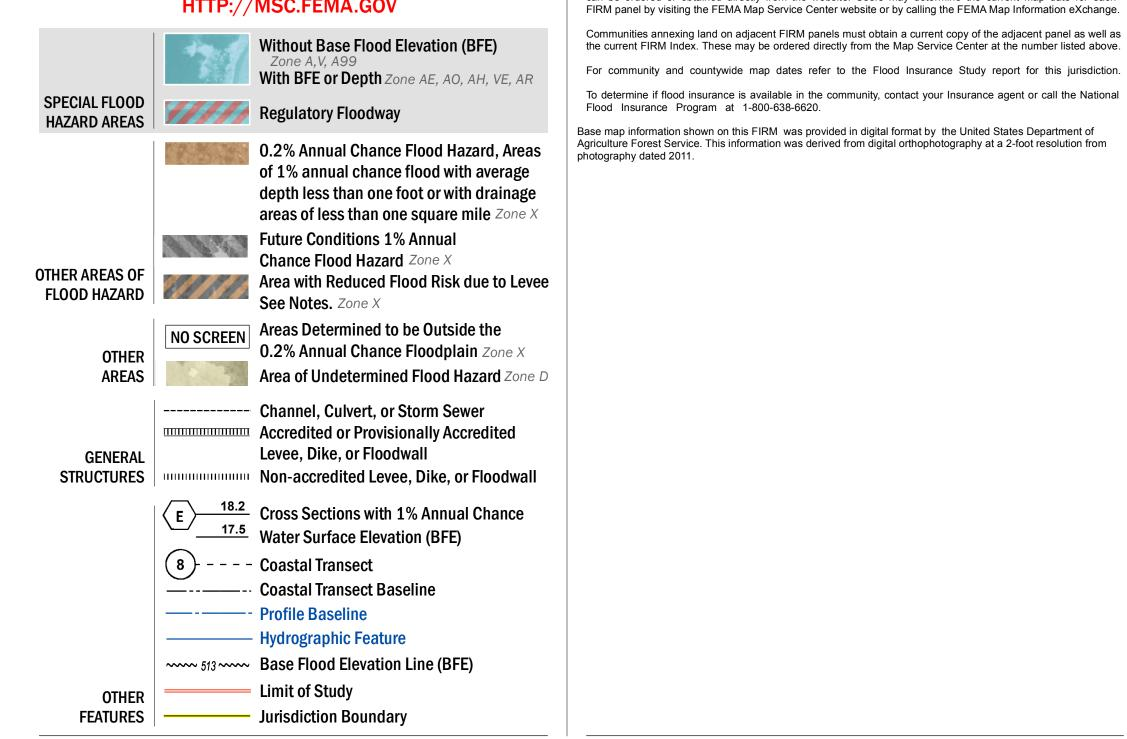
of Map Change, a Flood Insurance Study Report, and/or digital versions of this map. Many of these products

can be ordered or obtained directly from the website. Users may determine the current map date for each


³75⁰⁰⁰E

FLOOD HAZARD INFORMATION

SEE FIS REPORT FOR ZONE DESCRIPTIONS AND INDEX MAP THE INFORMATION DEPICTED ON THIS MAP AND SUPPORTING DOCUMENTATION ARE ALSO AVAILABLE IN DIGITAL FORMAT AT HTTP://MSC.FEMA.GOV

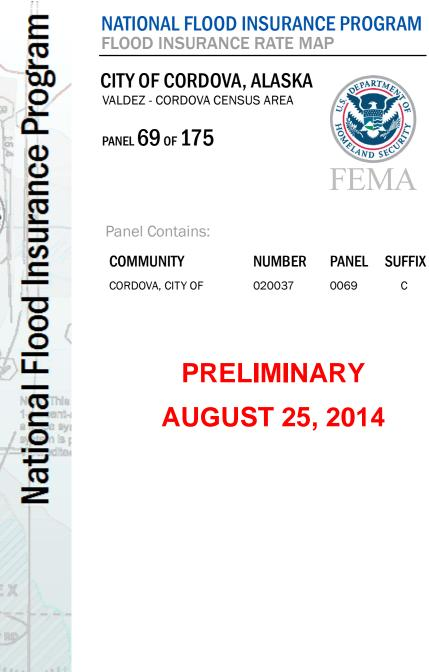


SCALE



PANEL LOCATOR





VERSION NUMBER 2.3.2.1

FEMA

С

MAP NUMBER 0200370069C

MAP REVISED