

Newtok Planning Group

Meeting: 1:30 to 3:30 pm, Thursday, April 13, 2017

Location: Bureau of Indian Affairs, 3601 C Street, Suite 1200

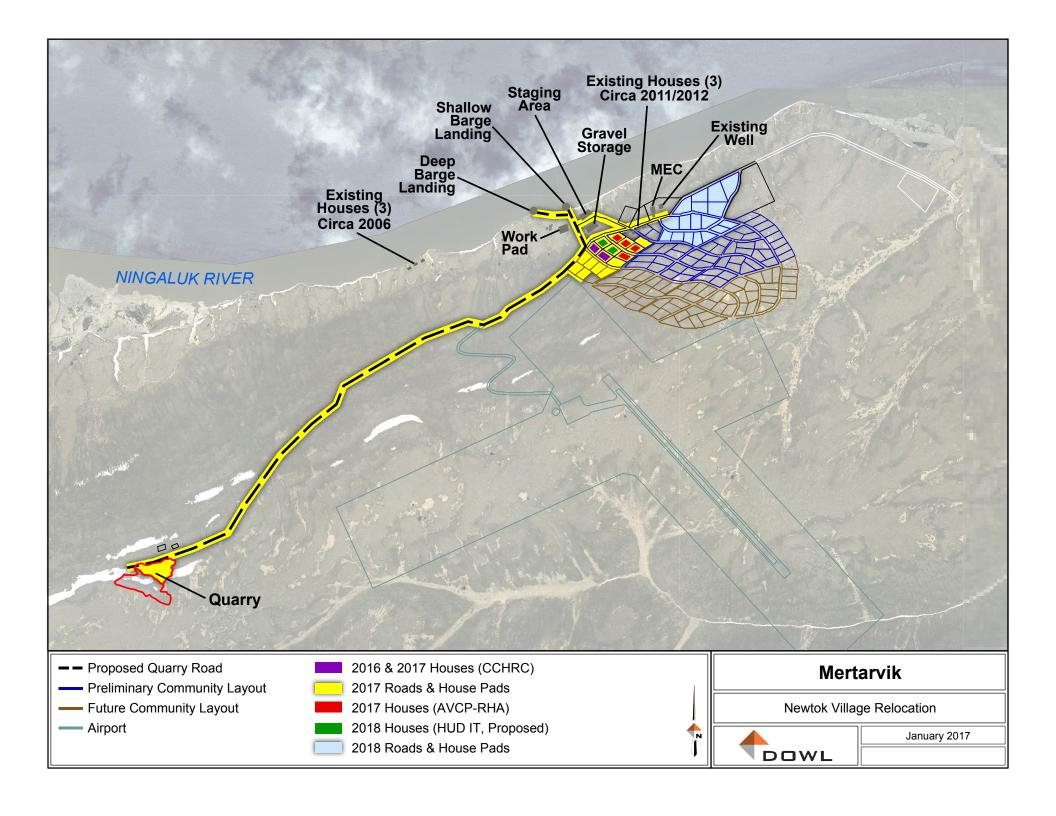
Teleconference Number: 1-800-315-6338; Access Code: 45881#

AGENDA

- 1. Welcome and Safety Minute: BIA (1:30 1:35 pm)
- 2. Introductions and Review of Agenda: Sally Russell Cox, DCCED/DCRA (1:35 1:45 pm)
- 3. Message from the Community: Romy Cadiente, Newtok Village Council (1:45 1:50 p.m.)
- 4. Groups formed since May 2016: Randy Romenesko, DOWL (1:50 1:55 p.m.)
 - a. Mertarvik Relocation Steering Committee (see also https://www.commerce.alaska.gov/web/dcra/PlanningLandManagement/NewtokPlanningGroup/MertarvikRelocationProjectSteeringCommittee.aspx)
 - b. Design and Construction Team
- 5. 2017 Construction Projects: Randy Romenesko, DOWL (1:55 2:05 pm)
 - a. Roads and Quarry Development
 - b. 2017 Homes
 - c. Mertarvik Evacuation Center
- 6. Other Housing (2:05 2:15 pm)
 - a. Mertarvik Housing Master Plan: Jack Hebert, CCHRC (2:05 2:10 pm) (See also https://www.commerce.alaska.gov/web/Portals/4/pub/mertarvik housing master plan.pdf
 - b. HMGP Buy-out Application: Brent Nichols, DHS&EM (2:10 2:15 pm)
- 7. Community Site Plan: Gavin Dixon, ANTHC (2:15 2:20 pm)
- Denali Commission Environmental Impact Statement: Don Antrobus, Denali Commission (2:20

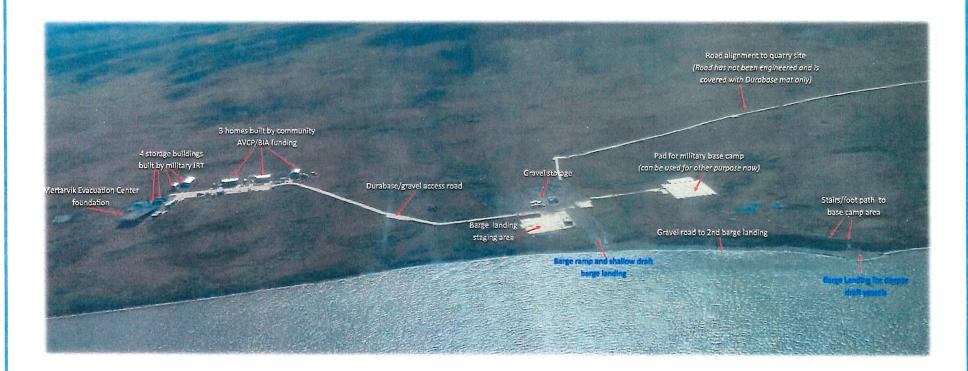
 2:30 pm) (see also
 https://www.commerce.alaska.gov/web/dcra/PlanningLandManagement/NewtokPlanningGroup/NEPADocumentation.aspx)
 - a. Other Infrastructure Projects
- 9. Mertarvik Energy Master Plan: David Lockard, Alaska Energy Authority (2:30 2:35 pm)
- 10. Unfunded Gap Items: Romy Cadiente, Newtok Village Council (2:35 3:00 pm)
- 11. Agency Updates (3:00 3:25 pm)
- 12. Next Meeting between July and September 2017 (3:25 3:30 pm)

*We will have an interpreter at the meeting and will allocate time during each agenda item for this.



Progress at New Mertarvik Town-Site

Photo Credits: State DCR, Denali Commission, Native Village of Newtok





Homes #4, 5 and 6 Constructed in 2012



Home #7 Constructed in 2016

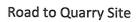



Foundation for Evacuation Center



Barge Landing Facility







Quarry Site



Water Well

Newtok is Losing an Average of 72 Feet of Shoreline Each Year Infrastructure is Being Destroyed at a Steady Rate


Photo Credits: State DCRA, State DOT&PF, Denali Commission, NOAA



Barge Landing Destroyed in 2005



Boat Dock Destroyed in 2006



Threatened School



Subsiding Ground Around Newtok Church



Flooding in 2005



Maximum Amount of Shore Line Lost in a Single Year: 300 Feet



Children at Risk



Threatened Homes



Accelerated Coastal and Riverine Erosion Due to Permafrost Degradation



Photo Credits: National Snow & Ice Data Center, Climate Nexus, USGS, Reuters, National Geographic

Newtok Will Become Unsustainable Due to This On-Going Threat Within 4 Years









	2017													2018											2019											
Project / Task	Jan	Feb	Mar	Apr	May	Jun	Jul	Aug	Sep	Oct	Nov	Dec	Jan	Feb	Ma	ır Apr	Ma	ay Jun	Jul	Aug	Sep	Oct	Nov	Dec	Jan	Feb	Mar	Apr	May	Jun	Jul	Aug	Sep	Oct	Nov	Dec
Barging																																				
Quarry Development																																				
Roads																																				
Quarry to Town																																				
In Town																																				
Housing																																				
HUD IT								She	il (2)									Co	mple	te (2)											(?)					
Title VI								She	II (2)											te (2)																
BIA (Training House)																			(1)																	
Pads							6												15												20					
FEMA + Partners																				(5)												(5)				·
																													1							
MEC								ĺ																												
Shell Design																																				
Shell Bid & Construct								ĺ			Bid								Con	struct							1		1							
Interior Design																											1									
Interior Bid & Construc	t																					Ì								(?)						
Power - Phase 1								ĺ														Ì					1		1							
Design								ĺ																												
Construct																																				
								ĺ																												
Sanitation Facilities															1																					
Landfill / HB Disposal															1														1							
							l	1																М					1						П	
School							l										1				Н	ome	Scho	ol or	in N	1EC										
															1							Ī														
Move				 				+++								1					Mov	e	9 Hc	mes	availa	able.	Popi	ulati	on 45	5 - 54	????	???				
																	1		1							Ī		I								



