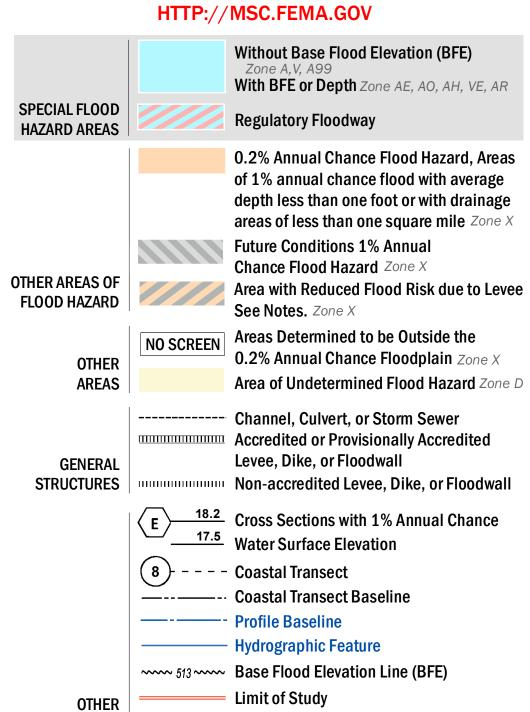


FLOOD HAZARD INFORMATION

SEE FIS REPORT FOR ZONE DESCRIPTIONS AND INDEX MAP THE INFORMATION DEPICTED ON THIS MAP AND SUPPORTING DOCUMENTATION ARE ALSO AVAILABLE IN DIGITAL FORMAT AT



Jurisdiction Boundary

FEATURES

NOTES TO USERS


from photography dated 2011.

For information and questions about this map, available products associated with this FIRM including historic versions of this FIRM, how to order products or the National Flood Insurance Program in general, please call the FEMA Map Information eXchange at 1-877-FEMA-MAP (1-877-336-2627) or visit the FEMA Map Service Center website at http://msc.fema.gov. Available products may include previously issued Letters of Map Change, a Flood Insurance Study Report, and/or digital versions of this map. Many of these products can be ordered or obtained directly from the website. Users may determine the current map date for each FIRM panel by visiting the FEMA Map Service Center website or by calling the FEMA Map Information eXchange.

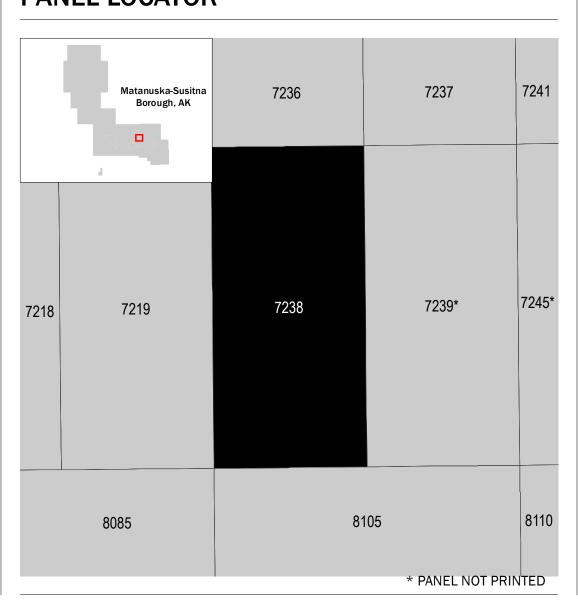
Communities annexing land on adjacent FIRM panels must obtain a current copy of the adjacent panel as well as the current FIRM Index. These may be ordered directly from the Map Service Center at the number listed above. For community and countywide map dates refer to the Flood Insurance Study report for this jurisdiction. To determine if flood insurance is available in the community, contact your Insurance agent or call the National Flood Insurance Program at 1-800-638-6620.

Base map information shown on this FIRM was provided in digital format by the United States Geological Survey (USGS), Matanuska-Susitna Borough GIS Department, Alaska State Geo-Spatial Data Clearinghouse, and Alaska Department of Natural Resources. Other information was derived from digital orthophotography at a 2-foot resolution

SCALE



PANEL LOCATOR



National Flood Insurance Program NATIONAL FLOOD INSURANCE PROGRAM FLOOD INSURANCE RATE MAP MATANUSKA-SUSITNA BOROUGH, AK and Incorporated Areas PANEL 7238 of 9855

Panel Contains: COMMUNITY MATANUSKA-SUSITNA

S ZONE X

NUMBER PANEL SUFFIX 020021 7238 BOROUGH

> **PRELIMINARY** 8/19/2016

> > **VERSION NUMBER** 2.3.3.2 **MAP NUMBER** 02170C7238F **MAP REVISED**