# Strengthening Local Resilience through Community-Based Adaptation Efforts

Sally Russell Cox, Alaska Division of Community and Regional Affairs Pagints, Resilience and Community-based Adaptation workshop September 20, 2016















"Not that long ago the water was far from our village and could not be easily seen from our homes. Today the weather is changing and is slowly taking away our village. Our boardwalks are warped, some of our buildings tilt, the land is sinking and falling away, and the water is close to our homes. The infrastructure that supports our village is compromised and affecting the health and well-being of our community members, especially our children."

Newtok Resident, from Mertarvik Strategic Management Plan


#### Newtok Shoreline Retreat, 2006 to 2014



"The Ninglick River is eroding toward Newtok at an average rate of 72 feet per year. The maximum yearly observed rate of erosion is 300 feet per year. At that rate, the Ninglick River would reach the community school by about 2017. The school is the largest and most important structure in the community. Its loss would severely impact the function and continued existence of the community."

U.S. Army Corps of Engineers, Revised Environmental Assessment, Newtok Evacuation Center, Mertarvik, Nelson Island, Alaska

## Newtok Shoreline, July 16, 2016



## Newtok Planning Group



## Participants in Newtok Planning Group

#### **Native Village of Newtok**

- Newtok Village Council
- Newtok Native Corporation

#### State of Alaska

- Alaska Department of Commerce, Community, and Economic Development group coordinator
- Alaska Department of Environmental Conservation (DEC)/Village Safe Water Program
- Alaska Department of Transportation and Public Facilities
- Alaska Department of Military and Veterans Affairs/Division of Homeland Security and Emergency Management
- Alaska Department of Education and Early Development
- Alaska Department of Health and Social Services
- Alaska Industrial Development and Export Authority/Alaska Energy Authority
- Alaska Governor's Office
- Alaska Legislative Representatives

#### **Federal**

- U.S. Army Corps of Engineers, Alaska District
- U.S. Department of Commerce, Economic Development Administration
- U.S. Dept. of Commerce, National Oceanic and Atmospheric Administration
- U.S. Dept. of Defense, Innovative Readiness Training Program
- U.S. Dept. of Agriculture, Rural Development
- U.S. Dep. of Agriculture, Natural Resources Conservation Services
- U.S Department of Housing and Urban Development
- U.S. Department of the Interior, Bureau of Indian Affairs
- U.S Department of Transportation, Federal Aviation Administration
- U.S. Environmental Protection Agency
- Denali Commission
- Alaska Congressional Delegation Representatives

#### **Regional Organizations**

- Association of Village Council Presidents, Regional Housing Authority
- Alaska Native Tribal Health Consortium
- Coastal Villages Region Fund
- Lower Kuskokwim School District
- Rural Alaska Community Action Program
- Yukon-Kuskokwim Health Corporation

## Partnering with the Village of Newtok since 2006

- Community-driven
- Voluntary
- Regular meetings and agency project updates provide for enhanced communication among community and agencies
- Collaboration has resulted in cost-savings and leveraging of resources
- Better coordination of work
- Reduced conflicts in project timelines and construction windows

#### Relocation Activities at Mertarvik, 2006 - 2016

2016 2006 2007 2008 2009 2013 2014

Construction begins

Road

on Mertarvik Access

- Newtok Planning Group (NPG) formed
- DCCED awarded EDA grant for Mertarvik Barge Landing Facility
- Newtok residents build 3 BIA homes
- · Geotechnical studies to inform design/construction of Barge Landing, Access Road, **Evacuation Center**,
- Airport · First Water Well drilled at Mertarvik
- NPG MEMBERS negotiate with Department of Defense innovative Readiness Training Program (IRT) to assist with relocation
- 2008 Mertarvík Community Layout Plan complete
- Evacuation Center EA & FONSI complete
- Geotechnical studies to inform Airport and Quarry development
- USACE Geotechnical Report completed

- Mertarvik Barge Landing Facility complete
- . IRT arrive at Mertarvik
- Mertarvik **Evacuation Center** (MEC) schematic design complete
- DOT/PF Geotechnical Report complete for Airport Location & Quarry Development
- MEC Construction **Documents** complete
- Mertarvík Quarry Mining Plan
- MEC foundation constructed complete
  - · MEC Water Well and Septic System complete
  - Mertarvik Quarry blasted/opened
  - Mertarvík Community Layout 2011 Update complete
  - Mertarvik Relocation Report complete

- Mertaryik Access Road construction complete
- Newtok residents build 3 SIP homes
- Mertarvik Strategic Management Plan complete
- Mertarvik Waterfront **Development Study** complete
- SWA Hut and Davis **Hut** constructed
- · IRT 5-year commitment to Mertarvik complete
- Mertarvik Airport Layout Plan complete
- \* Mertarvik Paper Plot and 2015 Community Layout update complete
- . Hazard Mitigation Grant Program application submitted to FEMA for 12-Home Relocation Project
- FEMA Approves Phase 1 of 12-Home Relocation Project
- . Newtok Tribal Hazard Mitigation Plan Update completed

- Newtok Relocation Project -Environmental **Assessment Scoping** is complete.
- Newtok **Environmental Site** Inventory & Assessment complete
- Mertarvík **Evacuation Center** Assessment and Construction Feasibility Study complete
- Mertarvik Housing Master Plan begins

Road alignment to quarry site (Road has not been engineered and is covered with Durabase mat only) 3 homes built by community AVCP/BIA funding 4 storage buildings Pad for military base camp built by military IRT (can be used for other purpose now) Durabase/gravel access road Mertarvik Evacuation Center Stairs/foot path to foundation base camp area Barge landing Gravel road to 2nd barge landing staging area Barge ramp and shallow draft barge landing

## Alaska Climate Change Impact Mitigation Program

- Established to provide funding and technical assistance to communities imminently threatened by climate-related natural hazards.
- Intended to assist impacted communities develop planned approach to shoreline protection, building relocation and/or eventual relocation of the village.
- Also intended to address Alaska Congressional Delegation's request that State of Alaska participate with federal government in addressing climate-change impacts on Alaska's communities.













## Hazard Impact Assessments

- Identify and document climate change-related hazards
- Second Second
- Recommend solutions to mitigate impacts of local natural hazards, taking into account financial considerations





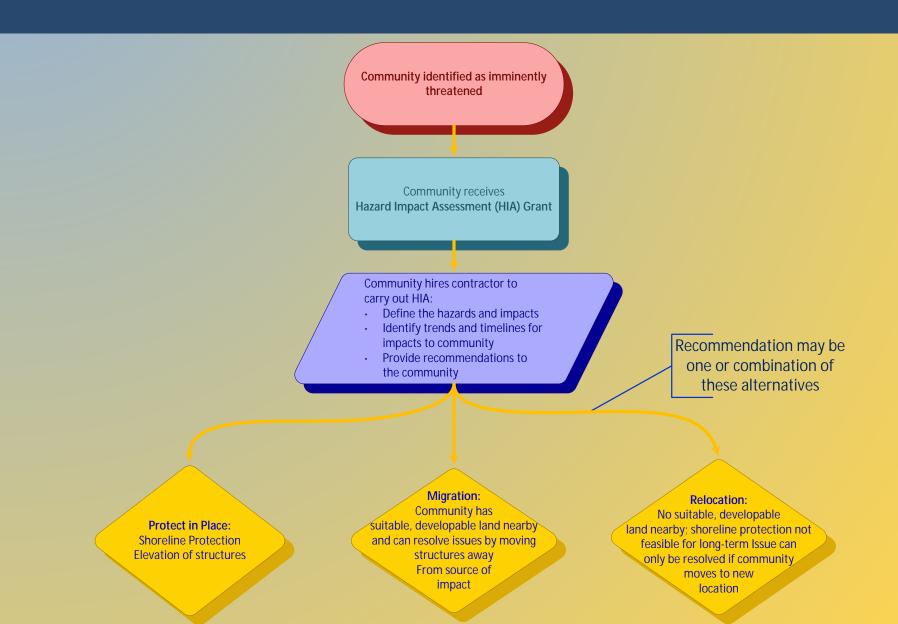








#### Community Decision-Making Process: Phase 1



## Communities receiving Hazard Impact Assessment Grants



#### Kipnuk Hazard Impact Assessment

Recommendations will provide basis for Community Planning Grant

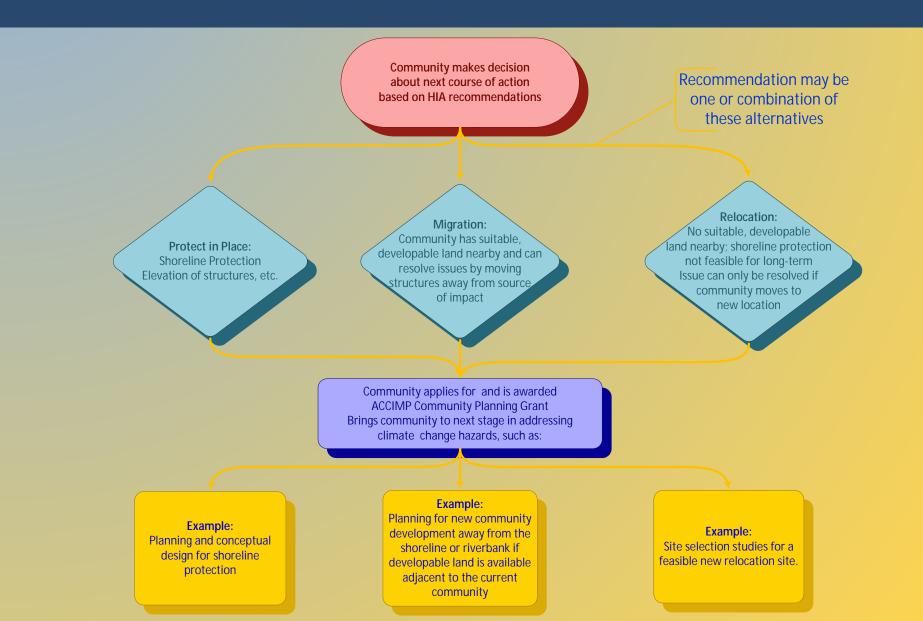
- Shoreline protection to reduce rate of riverbank erosion, such as sheet piles, rip-rap, seawall, and river course modification
- Elevate structures above flood levels. Use of appropriate foundations such as pile or triodetic foundations to address permafrost degradation
- Adopt building code setting minimum floor height for new structures
- Install flood warning system including monitoring component to collect data for forecasting severity of storm surges
- Construct levee system to protect village from flooding
- Insulated pads to elevate the relative ground surface



## Communities receiving Adaptation Planning Grants



#### Community Decision-Making Process: Phase 2



## Shishmaref

- Seawall has been built to protect community as a temporary measure
- Community looking at relocation as long-term solution



## Shishmaref Community Relocation Site Selection Feasibility Study

- Community hired consulting firm (URS Corporation) to:
  - work with community to organize and review prior relocation studies
  - reconfirm community values and technical considerations for site selection criteria
  - evaluate remaining candidate sites and need for any new sites
  - identify at least one relocation site with broad community support and reasonable constructability
  - identify initial next steps for pioneer development.



## Shaktoolik

Berm between village and the beach is composed largely of naturally deposited driftwood logs

Village becomes an island during storm surges, and then it is additionally threatened by ocean waves throwing

these logs into town



#### Shaktoolik Evacuation Shelter Design Analysis Report

Shaktoolik hired a contractor to develop a concept-level design for an elevated structure which will provide shelter for the community during emergencies, principally during storm surges, but also in other extreme weather events and serve other non-emergency functions.



#### Unalakleet

Community has developable land nearby and can resolve issues by moving infrastructure/facilities away from source of impact



#### Foothills Master Plan and Subdivision Design Project

Directs new development to higher ground, away from impacts of erosion, flooding, and storm surge.







Photo: Sally Russell Cox

## Mertarvik Strategic Management Plan

Sets a common vision for relocating the village of Newtok to

relocation site on Nelson Island.



Strategic Management Plan

Newtok to Mertarvik

March 2012



Nunaullemteggun ikayuqulluta tamamta, assirluta aknirtenritellerkamtenun, nuggtarllemtenun ciunerkamteni

a community that builds together for the safe and healthy future of Newtok

#### Mertarvik Relocation Plan



",	Ciocacio	on i lan	-	Z Z Z Z Z Z Z Z Z Z Z Z Z Z Z Z Z Z Z	Har for the high and houlding frieze of Prinetals				
	Uplluteng Getting Ready	Upagluteng* Poneering ************************************	ALCO N	ass'paluteng Transition	Picturiluni* Final Move **Wa make #* a Tuple	Strategic Foo	us Areas		
9					······································	Site Preparation			
Preparado	Sample Sa			·		$\overline{\uparrow}$	Fund, develop townsite plan     Fund, carry out survey     Resolve land ownership questio     Determine lot allocation strate;		
Pamportation	55 55 min 18 min spri						Construct pioneer roads     Establish basic housing develops     Develop quarry resource		
Date	PROPERTY AND NOTICE IN		7		-	Building Capacity			
	Inglish and but	Seat plane	=		Table 1	2554	I Identify partnership team 2. Define MCDC role, strengthen 3. Assess needed skills, create trai		
House	10 <sup>10</sup>	22 88	)		,,,,,,,,,,,,,,,,,,,,,,,,,,,,,,,,,,,,,,		Assess regional demand for roc     Build relationships with foundat		
- 1			)	( o _ )-	······	Emergency R	esponse + Public Health		
Dreking Water, Sewer & Solid Water	is had one	Story Arrive Control of Story		Sommer's traffic sections		46	Redesign MEC if necessary     Hire MEC construction manage     Develop, implement MEC fundi     Identify health professional pior     Complete MEC vertical constru     Develop long-term plan for clin		
			Property 1	· · · · · · · · · · · · · · · · · · ·	······	Housing	ar Develop long term plant for the		
Health & Sofety				Secretary Secretary	<b>(</b>	nousing and	Complete site preparation task     Conduct housing survey     Develop a housing strategy		
premarication		de				P////SR	Relocate houses     Implement housing programs     Research housing energy technology		
			3mmmi		No. of the last of	Drinking Wate	er+ Sanitation		
Education		Part of the last o		med showing and a region	Name of the last o	P	I. Identify practical system alterna     Evaluate + select alternatives     Develop business plan		
			-	0 0			4. Pursue funding for design + con		
Ang			Security Control of the Control of t	Control of the contro	······································	= project in	itiation = project maintenance		
Coremanity Resources					<b>***</b>	П			

_							
		2012		2013		2014	
Strategic Focus Areas		spring	fall	spring	fall	spring	fall
Site Preparation							
*	Fund, develop townsite plan     Fund, carry out survey						
	3. Resolve land ownership questions						
	Determine lot allocation strategy     Construct pioneer roads						
	Establish basic housing development rules						
7. Develop quarry resource Building Capacity							
bullating Cap	I Identify partnership team						
	Define MCDC role, strengthen functions     Assess needed skills, create training plan						
	4. Assess regional demand for rock/gravel						
_	5. Build relationships with foundations						
Emergency	Emergency Response + Public Health						
# 6	Redesign MEC if necessary     Hire MEC construction manager and crew						
	3. Develop, implement MEC funding strategy						
	Identify health professional pioneer     Complete MEC vertical construction						
	Develop long-term plan for clinic						
Housing							
	Complete site preparation tasks     Conduct housing survey						
	3. Develop a housing strategy	_					
17/1009	Relocate houses     Implement housing programs			_		_	
	6. Research housing energy technologies						
Drinking Water+ Sanitation							
-85	I. Identify practical system alternatives     Evaluate + select alternatives						
	3. Develop business plan						
	<ol><li>Pursue funding for design + construction</li></ol>						

#### Community Decision-Making Process: Phase 3

Direct assistance to community on navigating governmental processes and resources available to achieve goals and projects needed to mitigate climate change impacts

#### **Establishment of Interagency Working Group:**

- Coordinated assistance to community to achieve recommendations
- Benefits: leveraging of resources, better coordination of work and reduced conflicts in project timelines and construction windows

#### Hiring Local Project Coordinator (Community Resident):

- Full-time local project coordinator to work with project staff, agencies, and community planning grant contractors
- Serve as advocate for funding through grants and other means to implement needed evaluations and action plans.
- Represent community at interagency meetings

#### Development of Comprehensive Strategic Management Plan:

- Contractor hired to develop strategic management plan which provides "blueprint" for how community and agencies will proceed to accomplish recommended actions.
- Contractor will work with community, local project coordinator, agencies and attend inter-agency meetings to develop strategic management plan, which will include:
  - Projected timelines/costs associated with projected relocation/shoreline protection
  - Sequence of tasks and subtasks that must take place
  - Entities responsible for specific tasks or activities
  - Best construction windows to reduce environmental impacts
  - Resources required

## Alaska Community Coastal Protection Project















#### Objective:

To increase community resilience to the impacts of natural hazards

#### **Essential Components:**

- Strong community leadership
- Agency support and collaboration
- Careful, effective planning

#### **Final Product:**

A Strategic Management Plan that provides a "blueprint" for how the community and agencies will work together to increase community resilience and implement adaptation actions over the short-term (0-5 years), mid-term (6-10 years) and long-term (11+ years).













## Strong Community Leadership

Community grant for full-time Community Coordinator (2 years) to:

- Sepresents community at interagency working group meetings
- Works with project staff, inter-agency group, and planning contractor on resiliency plan
- § Advocates for funding to carry out resiliency plan
- \*Funding for other community leaders to attend inter-agency meetings

DCRA provides training, technical assistance and other support to Community Coordinator













## Agency Support and Collaboration

Organization of interagency working group (state/federal agencies and regional organizations):

Coordinated assistance to community to identify and achieve resilience actions, based on conventional funding channels of agencies

#### Benefits include:

- Severaging of resources
- better coordination of work
- reduced conflicts in project timelines and construction windows









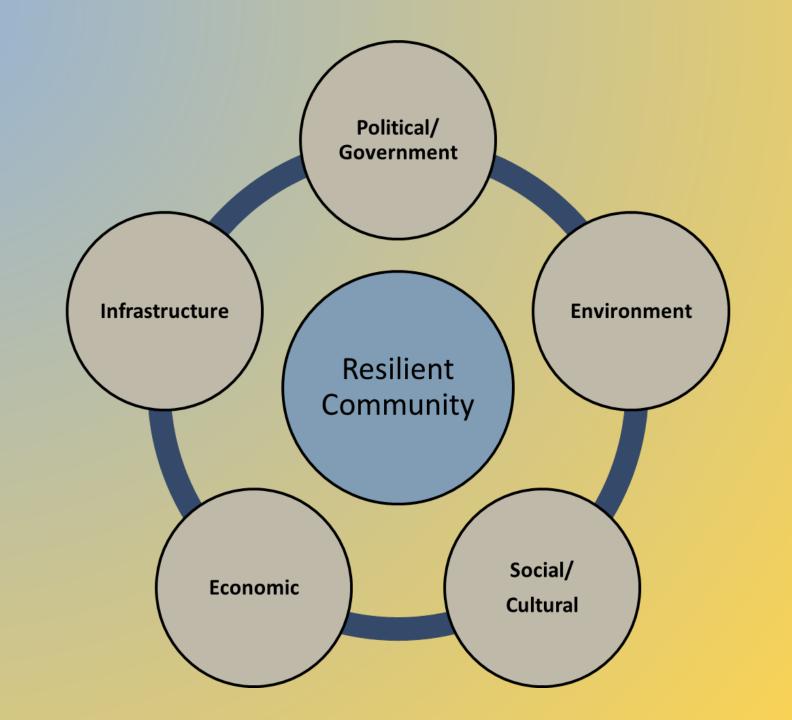




## Careful, Effective Planning

#### Comprehensive Strategic Management Plan:

- Projected timelines and costs associated with projected tasks or activities
- The sequence of tasks and subtasks that must take place
- The entities responsible for specific tasks or activities.
- The best construction windows to reduce environmental impacts
- The resources required
- The schedule of activities. Development of a strategic management schedule for activities will be an important product.



#### Phase 1

Identifying Issues, Values, Goals and Objectives

Literature Review

Community Surve


Values Survey

Elder Interview

High School Exercise

Community Gatherings







- Contains results of
  - Interviews and surveys
  - Literature review
  - Vision statement
  - Guiding principles
  - Resilience-related issues
- A living document
- Provides the foundation for the Strategic Management Plan

## Morking Group Meeting 3 Morking Group Meeting 4 Morking Group Meeting 5 Management Plan June 2016

#### Community Inter-Agency Planning Groups

- Planning Team
- Community Coordinator
- Local leadership from Tribe, City, ANCSA Village Corporation
- Regional Organizations
  - ANCSA Regional Corporation, Native Non-Profit Regional Organization, Regional Health Organization, Regional Housing Authority ...
- State Agencies
  - DCRA, Village Safe Water, DOT/PF, DHS&EM, Alaska Energy Authority...
- Federal Agencies
  - Corps of Engineers, FEMA, FAA, HUD, EDA, USAD RD ...

## Development of Strategic Management Plan

**Identification of Issues** 

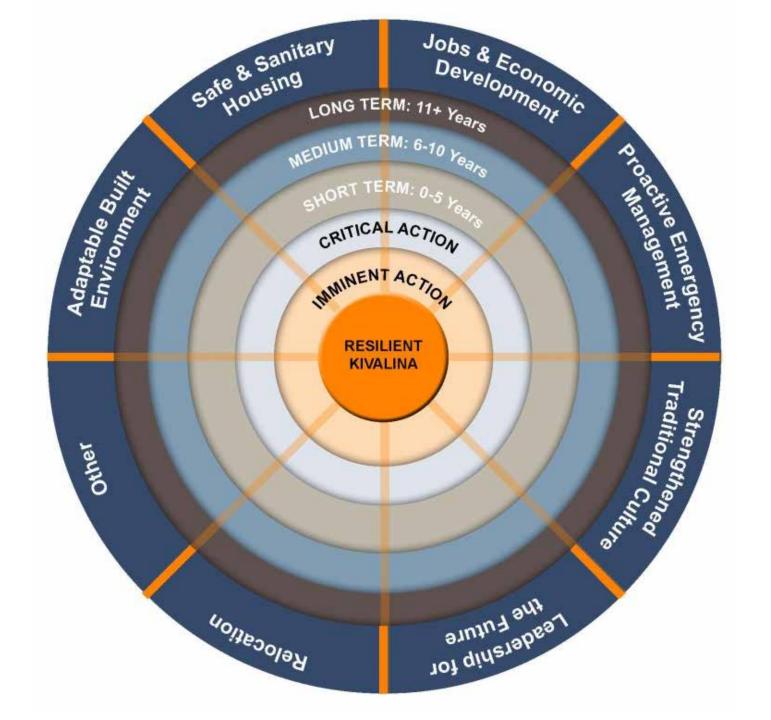
**Strategic Focus Areas** 

**Preliminary Planning Schedule** 

Work Breakdown Structure

**Identification of Imminent and Critical Action Items** 

Strategic Management Plan





Online at:



#### Sally Russell Cox State of Alaska

Department of Commerce, Community, and Economic Development Division of Community and Regional Affairs

Email: sally.cox@alaska.gov

Phone: 907.269.4588

Web:

http://commerce.state.ak.us/dnn/dcra/PlanningLandManagement/ACCIMP.aspx

http://commerce.state.ak.us/dnn/dcra/PlanningLandManagement/AlaskaCommunityCoastalProtectionProject.aspx

http://commerce.state.ak.us/dnn/dcra/PlanningLandManagement/NewtokPlanningGroup/MertarvikStrategicManagementPl

an.aspx











